

## Forest Fire Statistics in Republic of Korea

Date: 1 June 2006

Period: 1 January to 31 May 2006

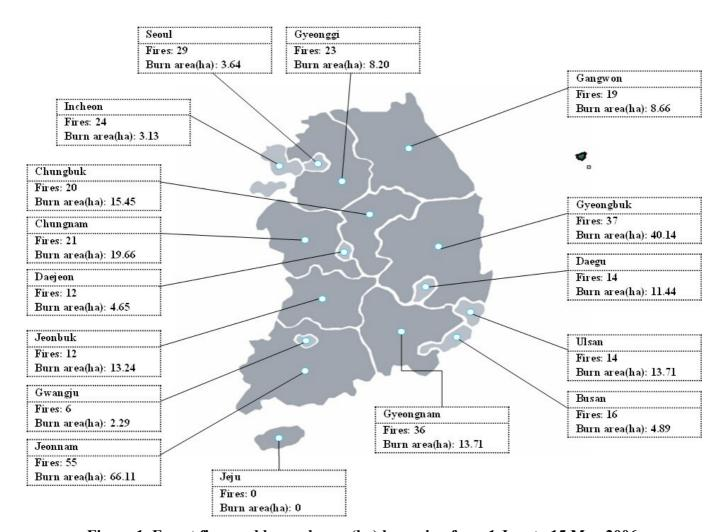


Figure 1. Forest fires and burned area (ha) by region from 1 Jan. to 15 May 2006.

Table 1. Forest fires and burned area(ha) by month from 1 Jan to 15 May 2006 and average for 10 years(1996-2005).

Month	No. o	of fires	Burned area (ha)			
	This season	Average 96-05	This season	Average 96-05		
Total	338	435	228.92	4,377.62		
Jan	48	26	29.13	32.51		
Feb	41	75	13.32	115.59		
Mar	175	137	154.48	363.1		
Apr	49	168	22.88	3,832.8		
May	25	29	9.11	33.62		

Figure 2. Forest fires and burned area(ha) by month from 1 January to 15 May 2006.

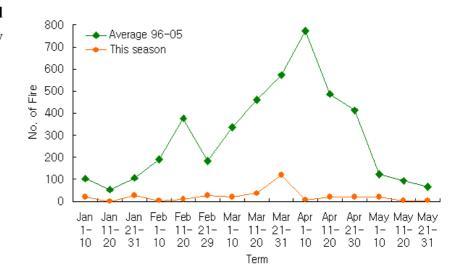
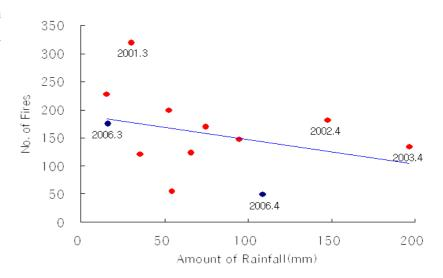


Figure 3. Forest fires distribution by rainfall per month from Jan. to May.



Specially, Forest fire is very dangerous on Aril in Korea, but fig 2 has shown different pattern on April. It was reduced due to rainfall on every holidays as follows the ch'ongmyong, one of the 24 seasonal divisions (about 5 April) and arbor day on April 2006.(Fig. 3)

Table 2. Forest fires by causes from 1 January to 15 May 2006.

Month	Visitors to	Burning rice	Burning	Smoking	Visitors	Children	Others	Total
	mountain	field/farm	trash		to graves	with fire		
Jan	23	3	3	4	1	2	12	48
Feb	15	15	2	4	0	3	2	41
Mar	73	39	19	12	4	7	21	175
Apr	24	4	6	3	0	1	11	49
May	16	0	2	2	1	0	4	25
Total	151	61	32	25	6	13	50	338

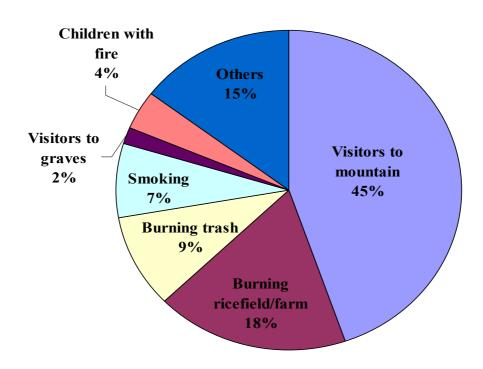


Figure 3. Forest fires by causes from 1 January to 15 May 2006.

## For more information;

http://www.foa.go.kr, http://forestfire.kfri.go.kr